

Business Focus Group Meeting - Resilient NJ

MEETING MINUTES

DATE:	April 29, 2022
TO:	All Meeting Attendees
FROM:	The Consultant Team
SUBJECT:	Resilient NJ-Atlantic County Coastal Communities (ACCR)-Environmental Focus Group
	Meeting II

A meeting was held April 7, 2022 at 3 PM with the Environmental Focus Group Members to discuss the Resilient NJ Project. The meeting was held via Microsoft Teams. The following were in attendance:

Name	Organization
Shurlana Stewart	Pleasantville Green Team
Amy DiCarlantonio	WSP
Jaclyn Flor	ENGenuity Infrastructure
Amanda Schermond	ENGenuity Infrastructure

The following was discussed at the meeting:

- 1. Jaclyn Flor, ENGenuity, started the meeting with introductions of the Consultant team and meeting participants.
- 2. Jaclyn Flor then went over the agenda, including the meeting objectives, introductions, Overview of what we heard, feedback on preferred scenario and next steps.
- 3. Jaclyn Flor explained that the primary objective of the meeting was to get feedback on the following key questions: 1. Based on the feedback provided to date on the Vision for the future of the Region and the Critical Assets that need to be protected, which projects should be advanced into a Preferred Suite of Projects, 2. Which projects would you like to see advanced into the Implementation Phase of this plan? Under the Implementation Phase we can advance projects through their respective planning phases such as concept design, planning studies, grant applications, capacity building, etc., 3. Are there any projects that are critical to the Region that are missing that you would like to see added?
- 4. Jaclyn Flor explained that the Atlantic County Region won the Innovation Award and that as a result additional funding is available for implementation.
- 5. Jaclyn Flor gave an overview of the Resilient NJ Project including the project goals and the engagement plan. Jaclyn explained how the scenarios were developed by looking at the vision of the project along with the region's assets.

- 6. Jaclyn Flor described that the key challenges in the region that were identified were shoreline protection, stormwater management, access and transportation, power and communications, equitable economic development, public facilities, and vulnerable populations.
- 7. Jaclyn Flor then went over the Scenarios including the Living Bay Master Plan and the Absecon Bay Keepers.
- 8. Jaclyn went on to the next Scenarios, which were Translate All Emergency Preparedness Materials, Evaluate and Improve Preparedness Actions for SVPS, Action Plan for Housing, Power and Communications, Installation of Solar Panels, and Community Microgrid Systems Study. Shurlana Stewart asked why other municipalities are not included for affordable housing. Jaclyn went on to describe the Bayside Shoreline Protection Scenario and explained it would rely on the USACE Back Bay Study. Jaclyn then went on to the describe the Bayshore Continuous Shoreline Protection Study, Absecon Bay Blue/Green Way, Beach Nourishment, and Offshore Breakwaters Study. Shurlana mentioned that we should focus on the project which are beneficial for municipalities as well as residents.
- 9. Jaclyn went on to describe the Living Streets Feasibility Study and Pilot Program, Living Streets, Stormwater Management Parks, Equitable Economic Development, Rezone Gardner's Basin and Delta Basin, Black Horse Pike Strategic Growth Corridor, Redevelopment Study and Vision Plan for Lower Risk Areas, and Bader Field Coordinated Dredge-Site Raising Compact Scenarios. Shurlana mentioned that Gardner's Basin is under green acers zone. She also mentioned that black horse pike is main evacuation route in emergency and runs through Egg Harbor Township, Atlantic City and Pleasantville. Egg Harbor Township turned areas along the black horse pike in to blue acres and would not able to have strategic growth.
- 10. Jaclyn Flor also reviewed that some of the feedback so far has been to implement a home elevation program, wetland restoration, expanding community solar, additional pump station locations, development of resiliency and wind institute, Stormwater Utilities, resiliency improvements for the ACMUA treatment plan, elevating roadways, blue economy expansion and to expand transit evacuation options.
- 11. Jaclyn Flor then asked for any additional feedback from the meeting participants. Shurlana was interested in Blueway and Greenway, as they felt it was a project that positively affected all of ACCR and raised environmental awareness and had economic benefits. Jaclyn replied that when this project will over it will make sure that project will continue and handle by one of leading agency. Shurlana asked that can we get funding from state and what are the next steps? Amy replied that we can certainly ask DEP about the funding for further steps. E

Action Items:

- 1. Public Meeting first week of May for last feedback on projects
- 2. Consultant Team to meet with DEP to discuss which projects are moving forward.
- 3. Action Plan will be mid-summer.













Agenda

- I. Meeting Objectives
- II. Introductions
- III. Overview of What We Heard
- IV. Feedback on Preferred Scenario
- V. Next Steps

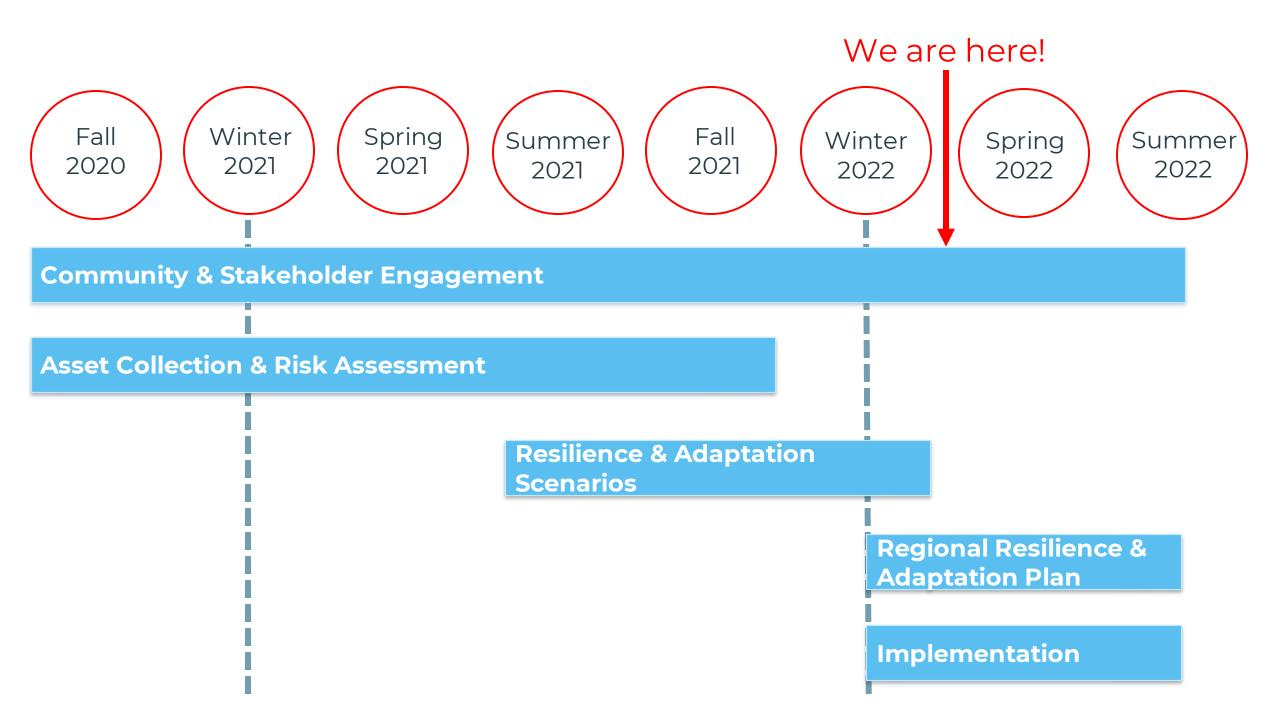


Meeting Objectives

Today, we are seeking answers to these key questions:

- Based on the feedback provided to date on the Vision for the future of the Region and the Critical Assets that need to be protected, which projects should be advanced into a Preferred Suite of Projects?
- Which projects would you like to see advanced to into the Implementation Phase of this plan? Under the Implementation Phase we can advance projects through their respective planning phases such as concept design, planning studies, grant applications, capacity building, etc.
- Are there any projects that are critical to the Region that are missing that you would like to see added?

Introductions











Overview Resilient NJ Project

Goal: locally-driven action plan.

- a) Stakeholder involvement throughout project
- b) Ensure local needs and visions are collaboratively developed
- c) Ensure actions are best-fit to unique characteristics of neighborhoods
- d) Achieve coherent strategy across region and broader Resilient NJ program



The Region is proud of its social fabric, diverse economy, and ecological assets

- A World Class Destination
- A Place People come to Gather
 - Conventions
 - Competitions & Pageants
 - Research & Innovation
 - Collaboration
- Critical to South Jersey's economy
 - Service Industry
 - Transportation
 - Energy
 - Healthcare
 - Marine
 - Education
 - Values Large employers and Small Businesses



The Region is proud of its social fabric, diverse economy, and ecological assets

- Connections with Nature
- Rich in ecological resources
 - Marshlands
 - Parks
 - Beaches
 - Waterways
- Characterized by its Diversity
 - People
 - Destinations
 - Landscapes
 - Activities
 - Modes of Transportation
- Innovation in Green Technologies

A resilience ecosystem. ACCR has increasingly integrated systems.



Asset Categories

Categories of Asset Types			
Government Services	City Halls	Municipal Buildings	
\triangle	Court Houses	Police Departments	
	Fire Departments	Post Offices/Delivery	
11111	Department of Public Works	Office of Emergency Management	
	Bridges	Power Plants	
	Bike Share Stations	Prisons	
Infrastructure	Brownfields	Rail	
л л	Bus Stops & Routes	Recycling Centers	
10-10	Contaminated Sites	Roads	
d have be	Culverts	Superfund Sites	
	Drainage Systems	Trails and Paths	
	Evacuations Routes	Utilities/Cell &Internet	
	Flood Control Structures	Water Towers	
Economic	Banks/Financial	Individual Businesses	
	Business Districts	Industrial Structures	
Tot	Commercial Structures	Large Employers	
	Beaches	Open Space	
Natural 🕑	Ecosystems	Parks	

Health	Animal Shelter	Hospitals
~~	Assisted Living Facilities	Mental Health F
	Dentist Offices	Nursing Homes
777	Doctors' Offices	Drug Treatment
	Farmer's Markets	Recreation Cent
	Food Assistance	Urgent Care Fac
Social & Cultura	Art Studios	Libraries
	Boardwalks	Marinas
(1) (1)	Festivals	Parades
	Community Centers	Places of Worsh
	Shuttle Services	Schools
	Fairs	Social Network

using	Apartments
	Single Family Homes
	Duplexes
	Multiplexes
Ш	Identification of Building with NFIP Policies

Facilities t Services ters cilities hip Social Networks Shelters

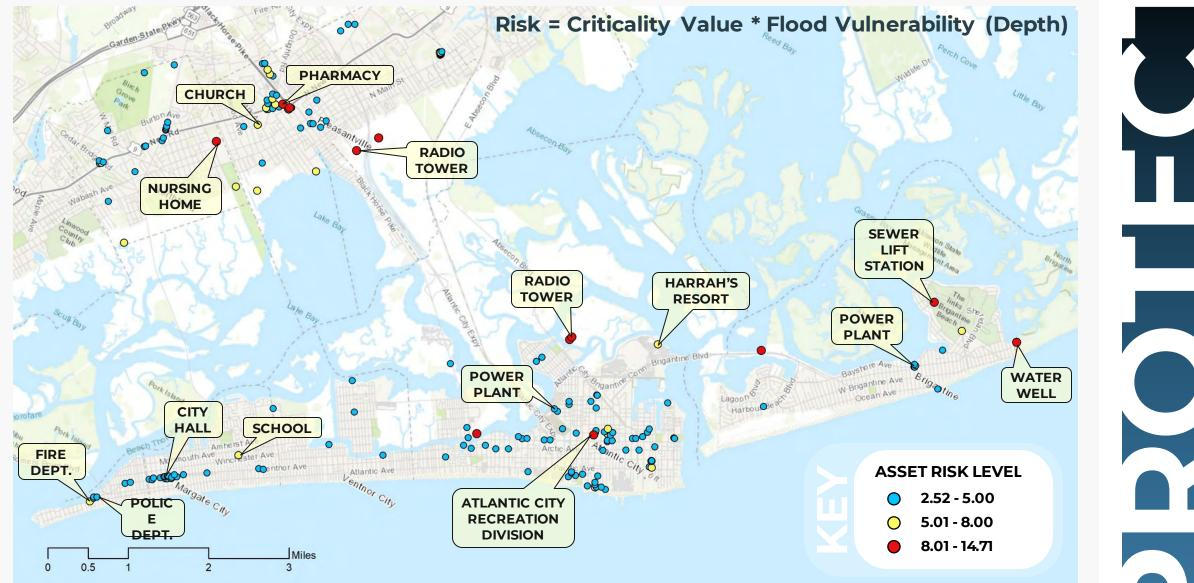
Townhouses/Rowhomes

Trailer Parks

Repetitive Loss (RL) and Severe Repetitive Loss (SRL) Properties



Critical Assets at Risk



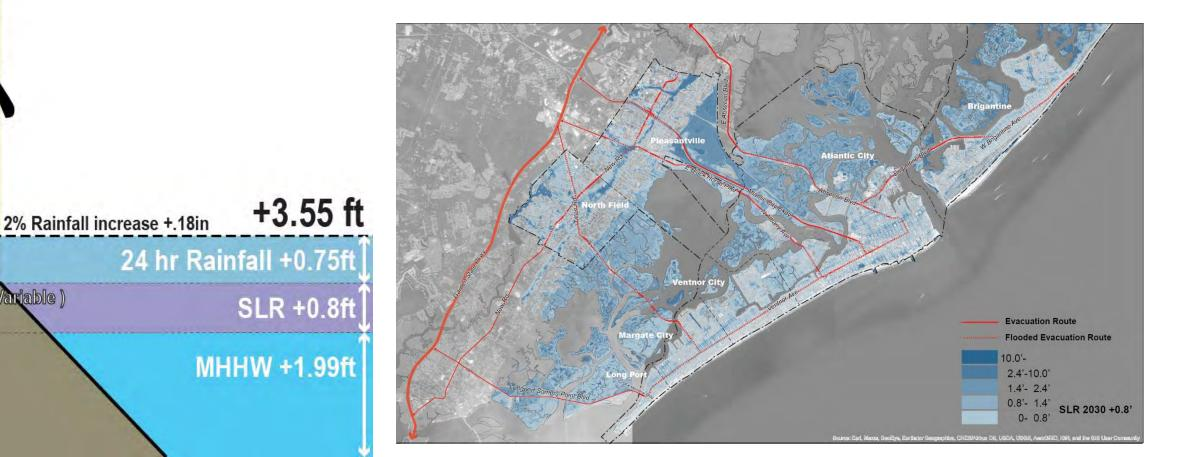
1% / 24-HOUR RAINSTORM: 2030

The amount of **rain** that will accumulate in a **24-hour** period for a **storm** with a **1**-in-100 (or **1**%) chance of occurring in 2030

• Sea Level Rise of 0.8'

Land +4 ft (Variable)

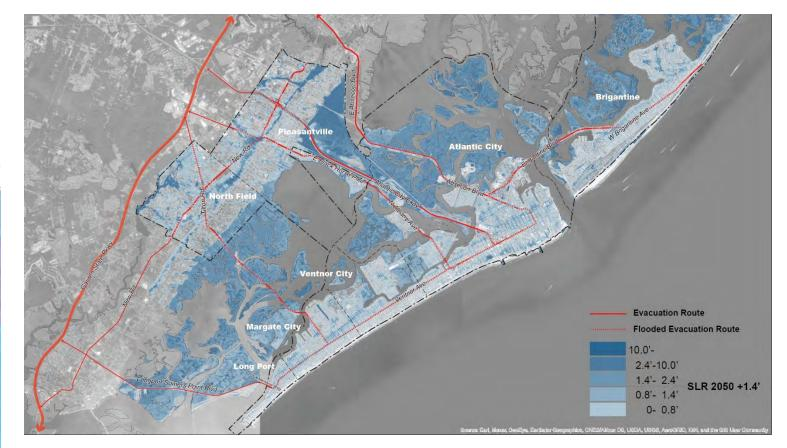
• 2% Increase in annual precipitation



1% / 24-HOUR RAINSTORM: 2050

The amount of **rain** that will accumulate in a **24-hour** period for a **storm** with a **1**-in-100 (or **1**%) chance of occurring in 2050

- Sea Level Rise of 1.4'
- 6% Increase in annual precipitation



+6% Rainfall increase +.54in +4.18 ft 24 hr Rainfall +0.75ft

Land +4 ft (Variable)

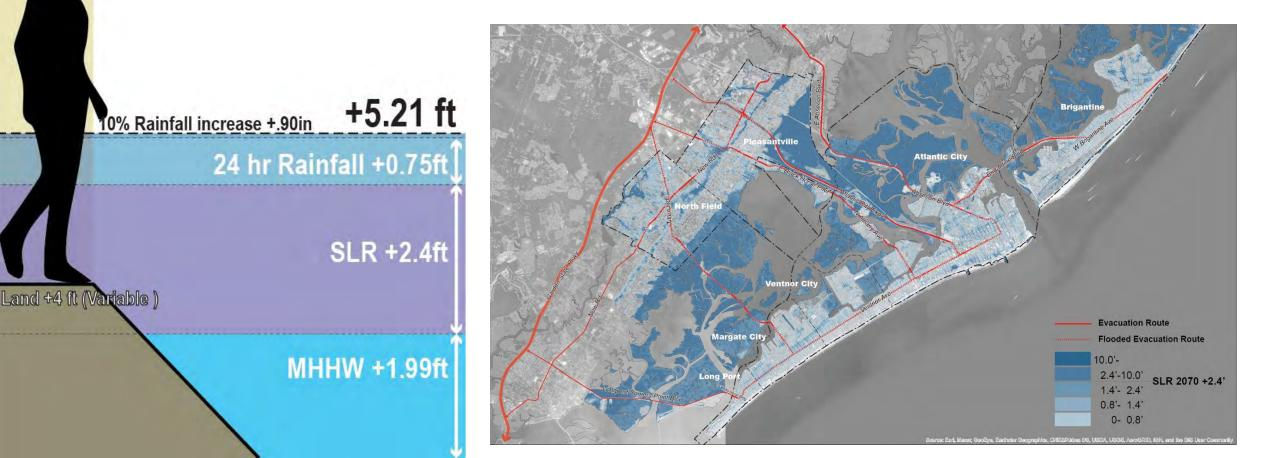
SLR +1.4ft

MHHW +1.99ft

1% / 24-HOUR RAINSTORM: 2070

The amount of **rain** that will accumulate in a **24-hour** period for a **storm** with a **1**-in-100 (or **1**%) chance of occurring in 2070

- Sea Level Rise of 2.4'
- 10% Increase in annual precipitation



SCENARIOS ARE BASED ON THE TEAM'S UNDERSTANDING OF THE REGION'S:

- **Vision** What do we value, and how can we see the region evolving to meet the challenges of the future?
- Assets What do we want to protect?
- **Risk and Vulnerability** Which areas are at risk?



RESILIENCE AND ADAPTATION SCENARIOS

What is a Resilience and Adaptation Scenario?

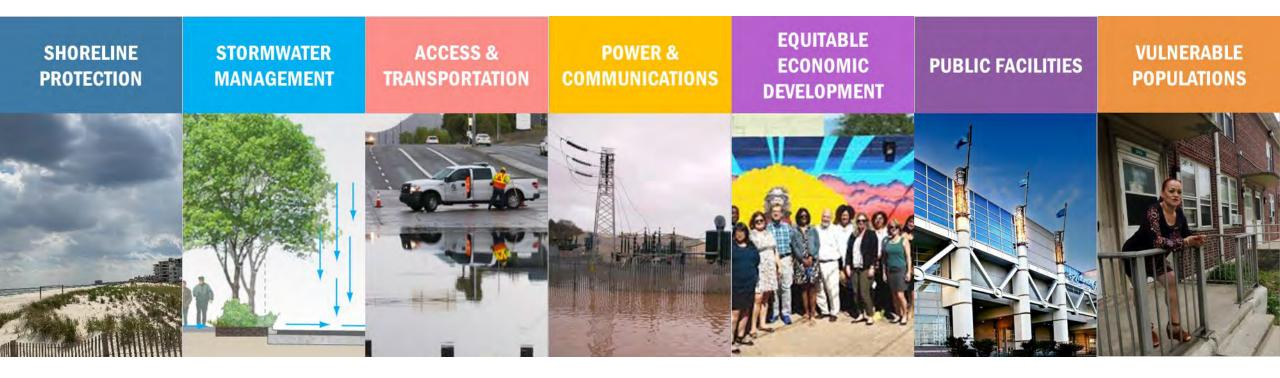
A suite of actions that will work collectively to increase resiliency over time.

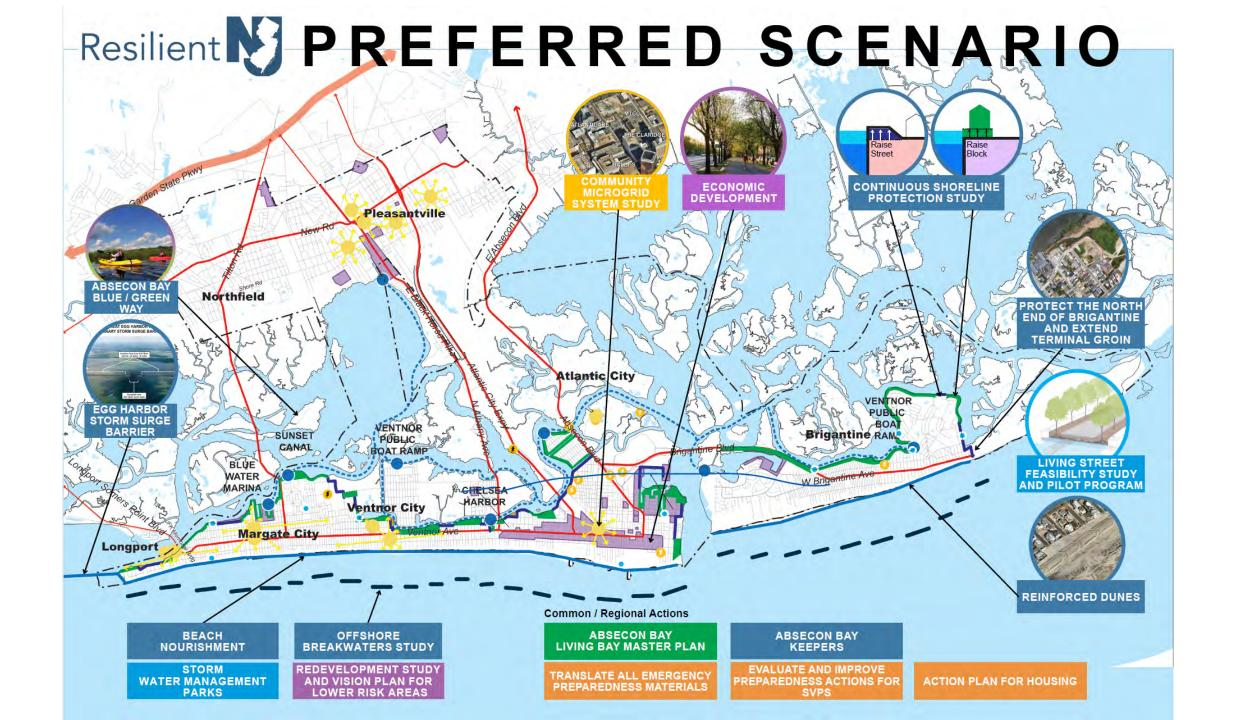
What actions should be included?





Key Challenges to Address





Living Bay Master Plan

Challenges

- Prolonged inundation, erosion and loss due to sea level rise in Back Bay Marshes will weaken protection of the surrounding communities and infrastructure from damage due to storm surge.
- Long term maintenance of the back bay tidal marshes requires **coordinated and securely funded intervention**.
- Implementing coastal resiliency projects within the region will likely face delays due to a backlog of applications

Goals

- Provide a framework to establish condition monitoring,
- Prioritize actions to restore habitats through thin-layer sand deposition in targeted locations and living shoreline improvements and coordinated use of resources (dredge sand) and funding.
- Create a means to streamline permit reviews resiliency projects, establish broader or more flexible limits for General Permits and expand use of In-Lieu-Fee mitigation option.
- Public Education to recognize the importance and value of back bay tidal wetlands in protecting the region from storm surge



THE ABSECON BAY KEEPERS

Establish a new non-profit organization: the Absecon

Bay Keepers

Absecon Bay Keepers will be a non-profit organization focused on stewardship of Absecon Bay, and working on behalf of the people and wildlife that depend on Bay through environmental action, advocacy, education.



Carry out the mission through a combination of:

- formal and nonformal environmental education programs designed to raise awareness of the residents and visitors to the region.
- Work to protect, preserve and restore the various fish and wildlife habitats that exist within the watershed.

Act as steward for Absecon Bay by:

- Promoting responsible, sustainable development.
- Working with local, county and state planners to ensure that land-use planning decisions reflect up-to-date science.
- Provide a resource to assist local, state and federal agencies to identify threats to the resiliency of the Bay and the abutting communities;
- Promoting comprehensive planning to guide the future of Absecon Bay

TRANSLATE ALL EMERGENCY PREPAREDNESS MATERIALS





Languages other than English spoken at home, by census track

Data Source: 2010 ACS, Janet Lau, Cartographer



Translate all Emergency Preparedness Materials into the multiple languages to reach all of the region's communities.

EVALUATE AND IMPROVE PREPAREDNESS ACTIONS FOR SVPS

Shelters

- Designated shelter for people w/ disabilities; children w/ special needs
- Power outlets for medical devices & accessible bathrooms
- Program focused on single parents
- Support services for residents w/ pets
- Food services to accommodate allergies/special diets

Evacuation

٠

- Evacuation vehicles to accommodate people with medical issues or medical devices
- Evacuation personnel training/planning (e.g., movement of medical equipment, people w/ disabilities, older adults in high-rise buildings)

• Outreach and Education

- Consistent region-wide evacuation plan information (social media and non-digital channels)
- Training on how to digitize documents/storage of essential documents for evacuation
- Monthly information sessions about resources and programs available for disaster preparation and assistance (e.g., access to food, medicine, medical devices, blankets etc.
- Social Services and Wellness
 - Ensure social services (e.g., homeless shelters) are more accessible throughout the region
 - Organize special teams to help community members access social service programs and mental health assistance during response/recovery phases.





ACTION PLAN FOR HOUSING

Adaptation Action Plan for Atlantic City & Pleasantville Housing Authority Communities and the Region's Senior Centers

Continuity of Service

- Elevate Electrical and Mechanical Equipment
- Solar Trellises on all surface parking lots
- Solar Panels on all rooftops
- Battery to provide off-grid capacity • at night
- Porous paving and green infrastructure planting to aid in stormwater management

Flood Mitigation

communities

Al an

Reprogram Ground Level

Long Term Strategies



Rooftop Solar

Solar Trellises

Relocated Mechanical Equipment



Altman Towers

Whittington Senior Living

Walter Buzby

Stanley Village

Charles P Jefferies

POWER AND COMMUNICATIONS

Harden all above grade utility poles, and bury utilities where possible
Install new generators at firehouses and other public buildings



INSTALLATION OF SOLAR PANELS

- Require installation of solar panels for all renovation and new construction projects above a specified dollar amount to increase energy resiliency during power outages
- Adopt Incentive Program to encourage installation of solar trellises at surface parking lots and batteries at all buildings to encourage bi-directional charging for electric vehicles



Rooftop Solar

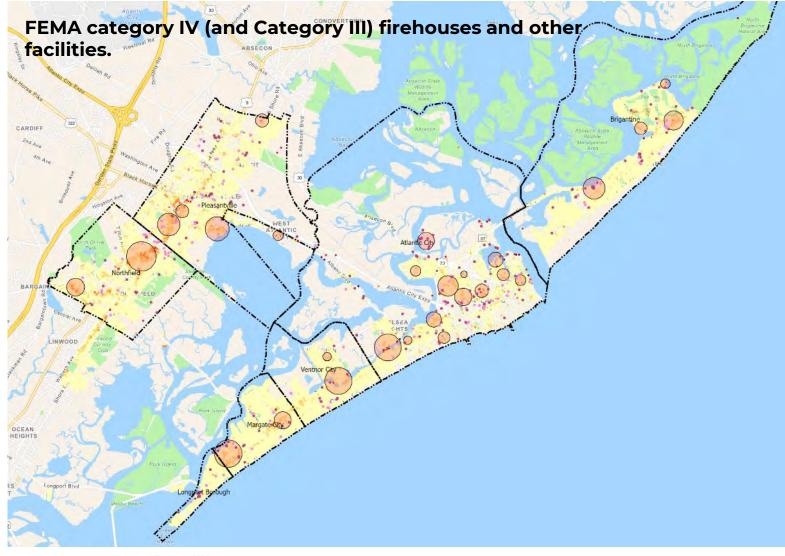
Solar Trellises





COMMUNITY MICROGRID SYSTEMS STUDY

- The microgrid clusters would be associated with facilities that are "Critical Assets at Risk of Flooding" (24hr/1%)
- Microgrids can be centered around schools, public facilities, casinos /hotels or other major sites that can provide emergency services / support.
- Coordinate with Atlantic City Electric (ACE) for access/logistics.





BAYSIDE SHORELINE PROTECTION



BAYSHORE CONTINUOUS SHORELINE PROTECTION STUDY

• Plan to look at a combination of raising sections of streets along the bayside and incentivizing development of key properties with bayside frontage to achieve enhanced shoreline protection measures to form a continuous bayside flood protection system.



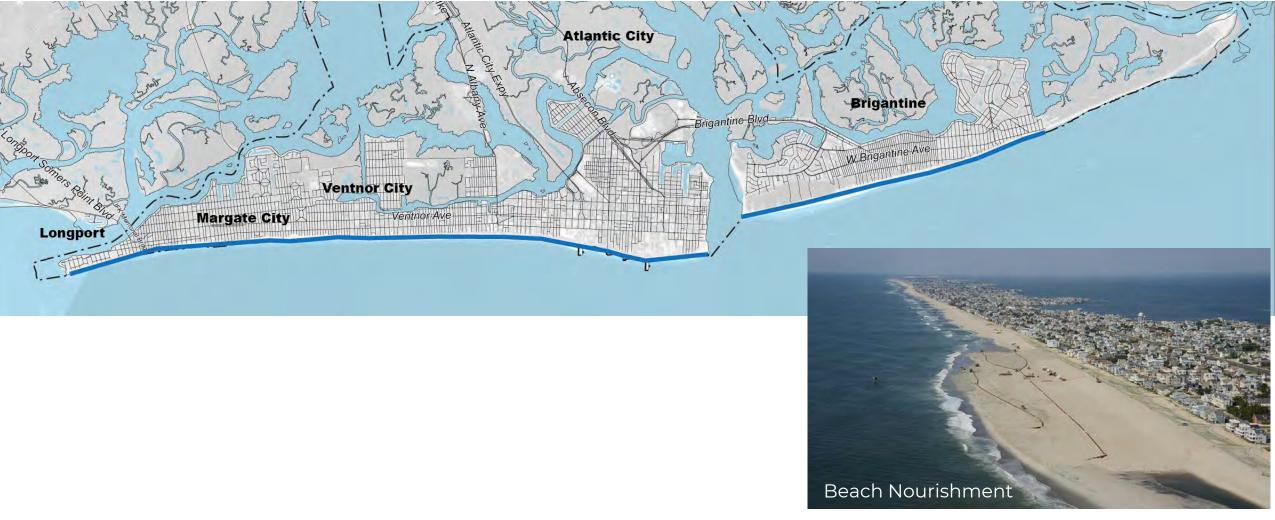
ABSECON BAY BLUE/GREEN WAY





BEACH NOURISHMENT

 Continue beach nourishment program, with gradual elevation increase to address increased height of surge over time





OFFSHORE BREAKWATERS STUDY

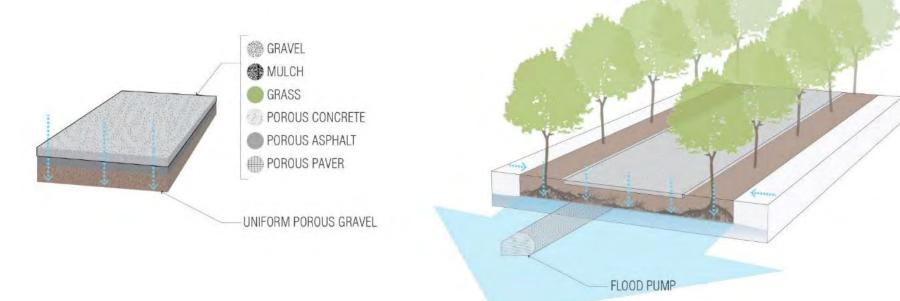




LIVING STREETS FEASIBILITY STUDY AND PILOT PROGRAM

- Living Streets Upgrade existing streets for subsurface conveyance without pipes. Networked Green Infrastructure offer groundwater reduction through evapotranspiration and structural soils.
- Use the roadway infrastructure to function as a performative network to *mitigate downstream flash flood risks and facilitate infiltration:*

Green streets allow infiltration.



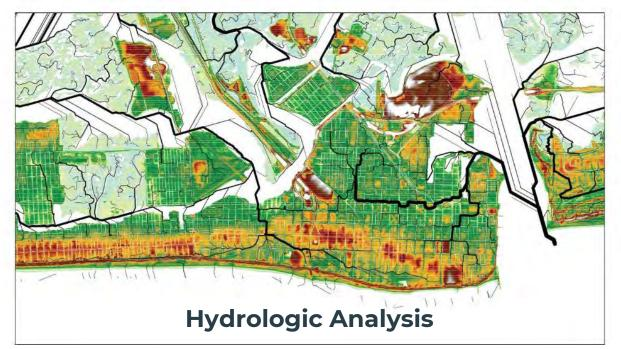
Blue streets convey water flow



LIVING STREETS

- •Upgrade existing streets as for subsurface conveyance witho ut pipes
- •Networked Green Infrastructure for groundwater reduction through





- 1. Start with Hydrologic analysis of the existing topography informs the location for the implementation of street adaptations.
- **2. Collect, store, and slow water** using the depth of the public right of way.



STORM WATER MANAGEMENT PARKS

•Create new 'storm water management parks' on city-controlled land. Link pump stations' effluent to new wetland parks





EQUITABLE ECONOMIC DEVELOPMENT

Rezone all parcels adjacent to Basin and marina for Industrial / Blue Economy related land uses
 Decommission U.S. Coast Guard Station Atlantic City and redevelop for Blue Economy land use
 Waterfront Special District / Development Corridor

Pleasantville

Ventnor City

Ceverage Black Horse Pike Road raising project to create new boulevard as corridor for economic development in Pleasantville

Atlantic City

Brigantine

W.Brigantine A

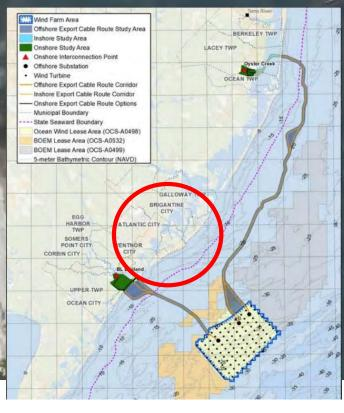
Long Port

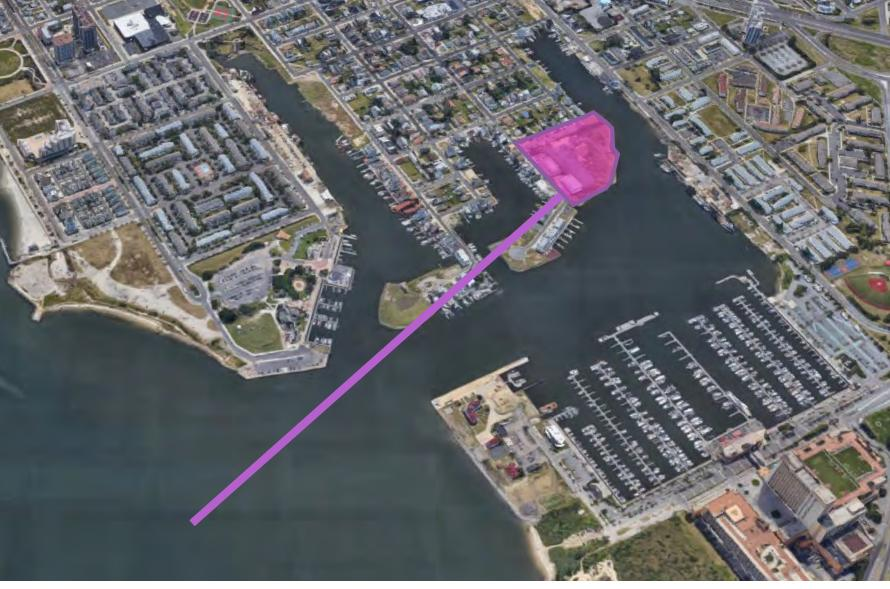
North Field

REZONE GARDNERS BASIN AND DELIA

BASIN

Rezone area around Gardners Basin and Delta Basin to allow for Industrial / Blue Economy related land uses







BLACK HORSE PIKE STRATEGIC GROWTH CORRIDOR

•Leverage *Black Horse Pike Road raising project (*Route 40 Atlantic County Drainage Project) to create new boulevard as corridor for economic development in Pleasantville





REDEVELOPMENT STUDY AND VISION PLAN FOR LOWER RISK AREAS

- Upzone areas in less vulnerable ('High and Dry') areas with access to housing and jobs to
 incentivize increased development
- Study potential for increased density to accommodate more affordable housing options for the region's existing residents (workforce etc.)



BADER FIELD COORDINATED DREDGE-SITE RAISING

- Coordinated program to dredge spoils from all ongoing and future dredging projects in the region to raise the Bader Field site.
- This will provide important synergies between local projects to improve storm water capacity and maintain navigational channels, and this ongoing economic development initiative.
- Redevelopment of Bader Field is of regional importance in providing a new potential engine of growth and jobs as well as a location for those displaced over time by the impact of climate change.



Feedback

- Home Elevation Program/Policy Changes
- Wetland Restoration incorporate short-term actions
- Expand Community Solar on Municipal Owned Land
- New Pump Station Locations
- Development of a Resiliency and WIND Institute
- Multi-Jurisdictional Natural Hazard Mitigation Plan Atlantic County short-term projects that set the stage for Resilient NJ
- Stormwater Utilities source of funding
- Resiliency improvements for the ACMUA water treatment plant in Pleasantville and the ACUA sewer plant in Atlantic City
- Elevating roadways in specific locations
- Blue Economy expansion in Atlantic City (NJEDA is funding an effort to remove barriers of development for several sites)
- Expand transit evacuation options



IV. Feedback on Preferred Scenario

V. Next Steps

Thank you!